20/01055/FUL - Land adj 7 Wakefield Rd Stalybridge

Photo 1 – Aerial view of the site



Photo 2 – view looking northwards along the north western boundary of the site, adjacent to the neighbouring properties at 1 and 3 Church Walk




Photo 3 – view from Kinder Street looking towards the application site, with the rear elevation of no. 7 Wakefield Road in the foreground



Photo 4 – view looking westwards along the southern boundary of the site (Wakefield Road frontage)




Photo 5 – view looking eastwards along the southern boundary of the site (Wakefield Road frontage)



Photo 6 – view looking towards the application site from the junction between Kinder Street and Church Walk to the north west of the site




Photo 7 – view looking westwards towards the application site along Kinder Street

